ALBION ROAD **ORLEANS COUNTY** CRANE ROAD FISHER ROAD CANAL LOCKPORT ROAD LOCKPORT ROAD **MALTBY ROAD** MALTBY ROAD JUDGE ROAD JUDGE ROAD PARK AVENUE ~ **BROADWAY** ORCHARD MAPLE AVE ROAD **PARK** PINE ST DRAKE STREET **VILLAGE OF** OAKFIELD SAND PIT **ROAD** TOWNLINE ROAD **TOWNLINE ROAD** TOWN OF BATAVIA THIS MAP WAS PREPARED FOR TAX PURPOSES ONLY AND IS NOT TO BE LEGEND RAILROAD STREAM OR DITCH McINTOSH & McINTOSH, LAND SURVEYORS

BATAVIA, NEW YORK

UNDER AUTHORITY

GENESEE COUNTY BOARD OF SUPERVISORS

Data converted to digital taxmap format, August 2004, by Weiler Mapping

TAX MAP INDEX

TAX MAP SCALE: SEE SCALE ON EACH SECTION MAP NUMBERING OF PARCELS:

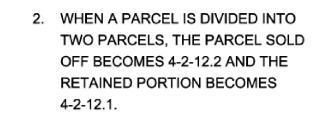
EACH TOWN IN THE COUNTY OF GENESEE HAS BEEN DIVIDED INTO "SECTIONS" DESIGNATED THUS - (6). ALL SECTIONS CONTAIN FROM TWO TO EIGHT FARM LOTS. WITHIN EACH SECTION ARE AREAS BOUNDED BY ROADS, RAILROADS, WATERWAYS OR OTHER NATURAL BOUNDARIES, WHICH ARE DESIGNATED AS "BLOCKS". EACH LOT OR "PARCEL" WITHIN THE BLOCK IS NUMBERED CONSECUTIVELY, STARTING IN THE NORTHWEST CORNER OF EACH BLOCK AND PROCEDING CLOCKWISE.

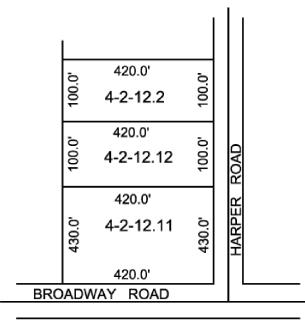
THEREFORE, THE PARCEL NUMBER FOR A SPECIFIC PROPERTY IS A COMBINATION OF THE NUMBERS OF THE SECTION, BLOCK AND PARCEL. FOR EXAMPLE, PARCEL NUMBER 4-2-12 MEANS THAT THE PROPERTY MAY BE FOUND ON SECTION MAP 4, IN BLOCK 2, AND THE SPECIFIC PARCEL NUMBER IS 12.

METHOD OF NUMBERING PARCELS WHEN LANDS ARE DIVIDED OR SUBDIVIDED:

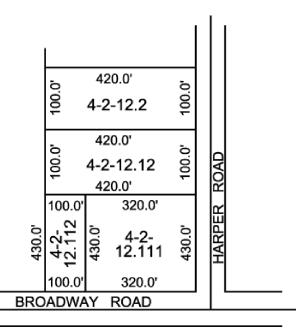


 SAMPLE PARCEL SECTION-4, BLOCK-2, PARCEL-12.





WHEN A PARCEL IS RESUBDIVISIONED SUCH AS 4-2-12.1, THE PARCEL SOLD OFF BECOMES 4-2-2.12 AND THE RETAINED PORTION BECOMES 4-2-12.11.



4. WHEN SUBSEQUENT DIVISION TAKES PLACE, THE PARCEL RETAINED IS ALWAYS NUMBERED WITH THE SUFFIX "1", WHILE THE SOLD OFF PARCEL IS SUFFIXED STARTING WITH "2" & NUMBERING UP CONSEC-UTIVELY.

5. IF A PARCEL IS MADE INTO A "SUBDIVISION" CONTAINING MANY LOTS, A NEW BASE NUMBER IS GIVEN TO EACH LOT RATHER THAN USING THE PROCEDURE EXPLAINED ABOVE.

ROAD OR RAILROAD BNDY MUNICIPAL BOUNDARY MAP SECTION

EASEMENT





TAX MAP TOWN OF OAKFIELD GENESEE COUNTY, NEW YORK GRAPHIC SCALE 1"= 2000'

INDEX MAP

MAP DATE: March 2024